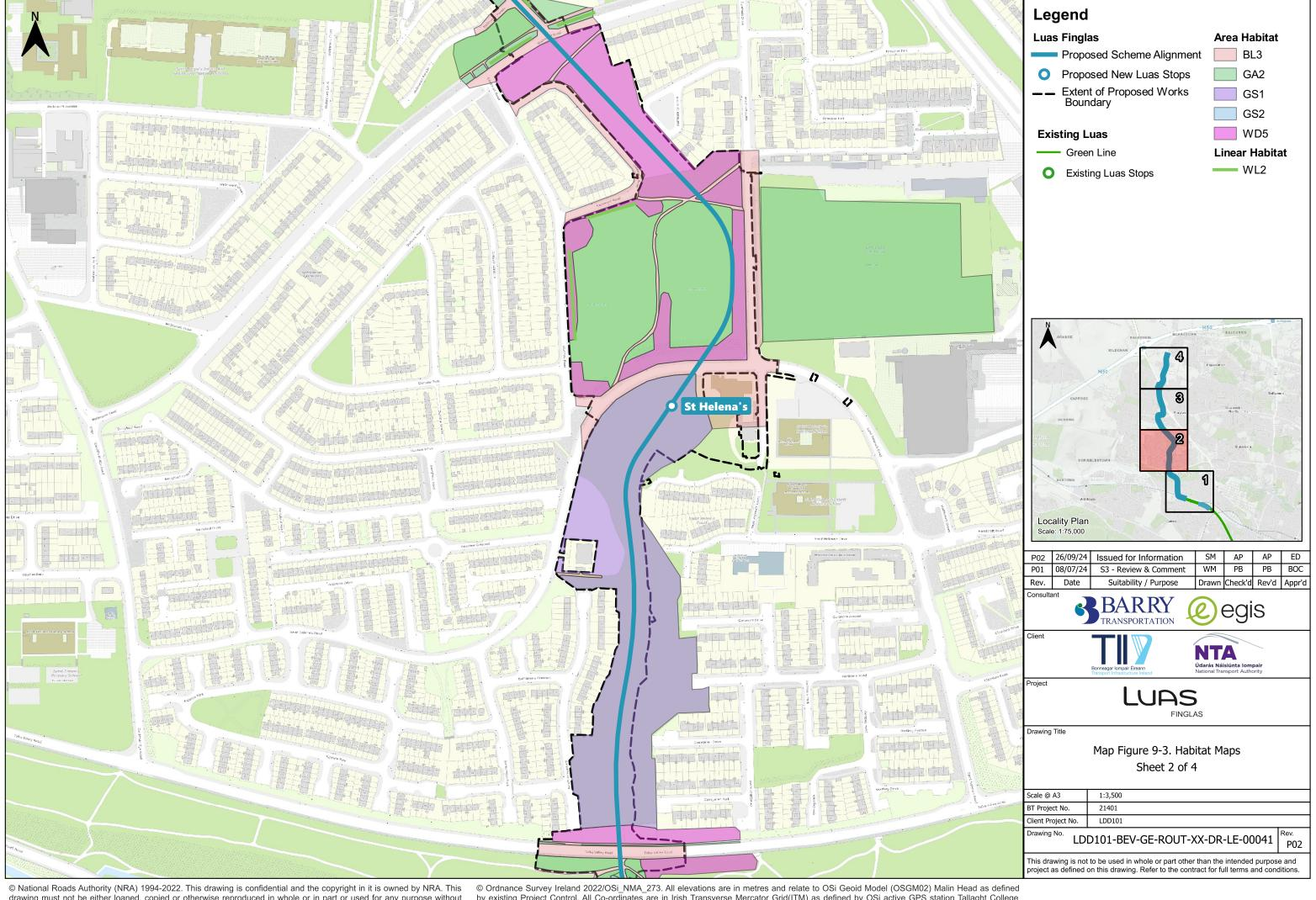


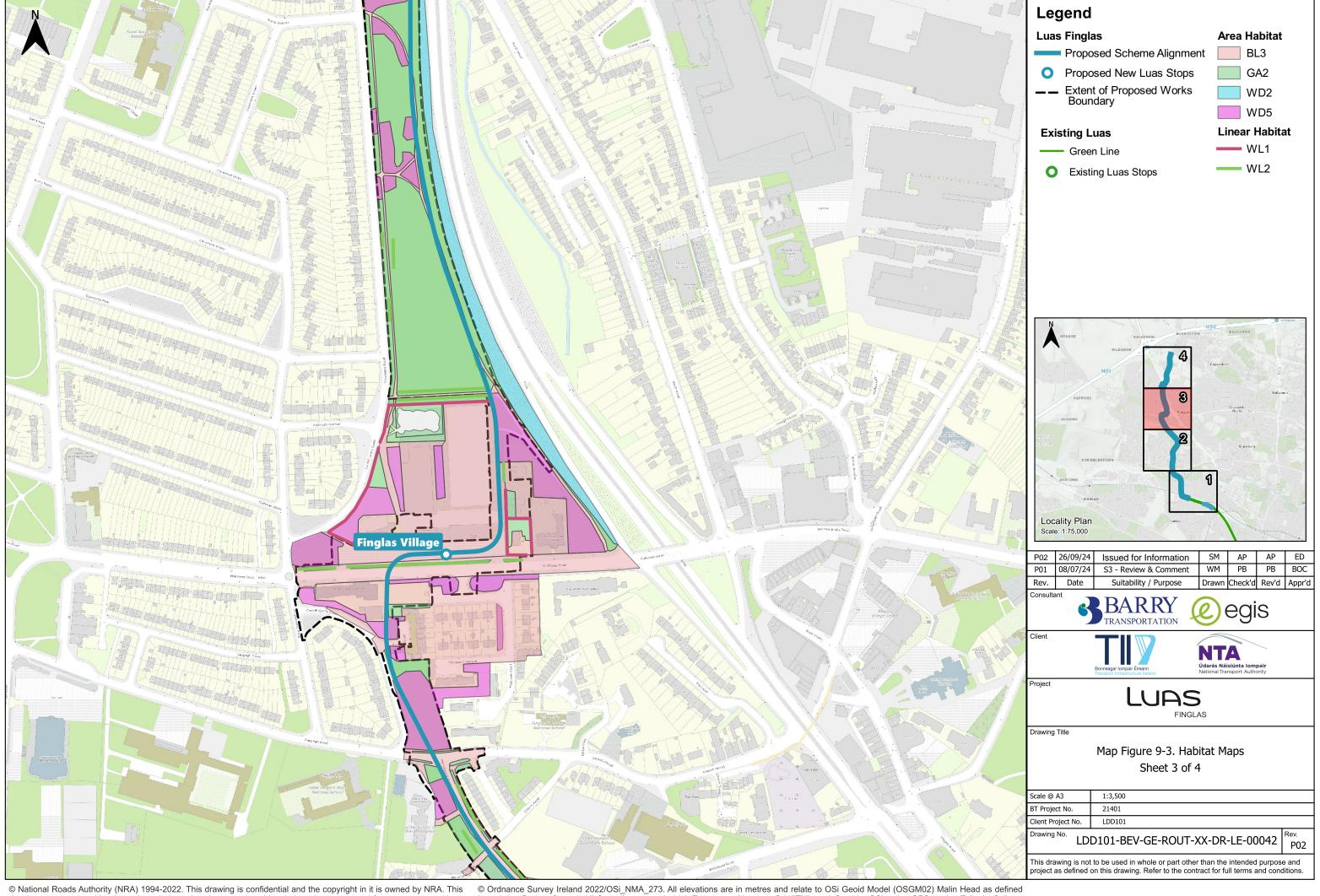
© National Roads Authority (NRA) 1994-2022. This drawing is confidential and the copyright in it is owned by NRA. This drawing must not be either loaned, copied or otherwise reproduced in whole or in part or used for any purpose without the prior permission of NRA. Transport Infrastructure Ireland (TII) is an operational name of the National Roads Authority.

© Ordnance Survey Ireland 2022/OSi\_NMA\_273. All elevations are in metres and relate to OSi Geoid Model (OSGM02) Malin Head as defined by existing Project Control. All Co-ordinates are in Irish Transverse Mercator Grid(ITM) as defined by OSi active GPS station Tallaght College (TLLG). Map data copyrighted OpenStreetMap contributors and available from https://www.openstreetmap.org



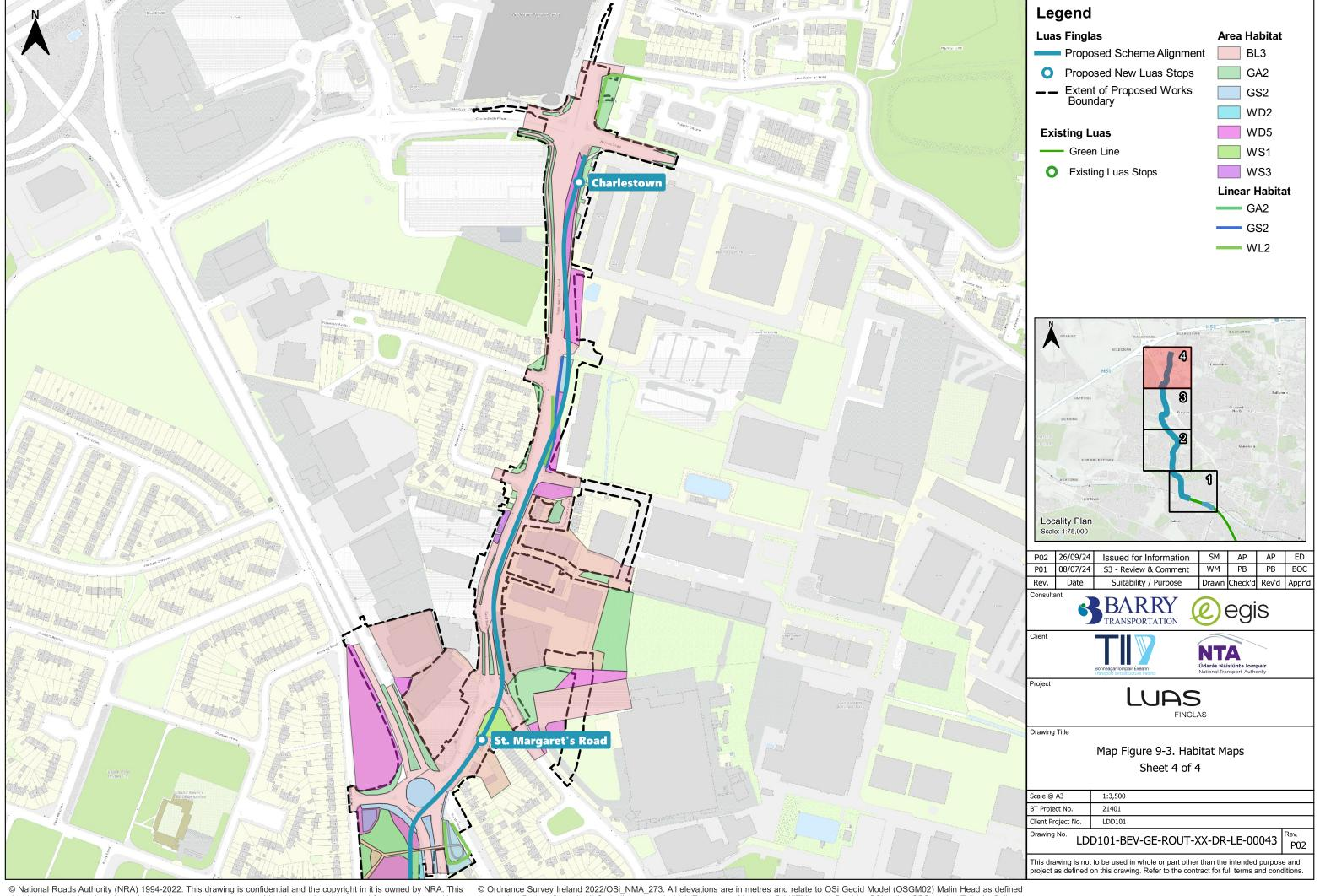
drawing must not be either loaned, copied or otherwise reproduced in whole or in part or used for any purpose without the prior permission of NRA. Transport Infrastructure Ireland (TII) is an operational name of the National Roads Authority.

by existing Project Control. All Co-ordinates are in Irish Transverse Mercator Grid(ITM) as defined by OSi active GPS station Tallaght College (TLLG). Map data copyrighted OpenStreetMap contributors and available from https://www.openstreetmap.org



© National Roads Authority (NRA) 1994-2022. This drawing is confidential and the copyright in it is owned by NRA. This drawing must not be either loaned, copied or otherwise reproduced in whole or in part or used for any purpose without the prior permission of NRA. Transport Infrastructure Ireland (TII) is an operational name of the National Roads Authority.

© Ordnance Survey Ireland 2022/OSi\_NMA\_273. All elevations are in metres and relate to OSi Geoid Model (OSGM02) Malin Head as defined by existing Project Control. All Co-ordinates are in Irish Transverse Mercator Grid(ITM) as defined by OSi active GPS station Tallaght College (TLLG). Map data copyrighted OpenStreetMap contributors and available from https://www.openstreetmap.org



© National Roads Authority (NRA) 1994-2022. This drawing is confidential and the copyright in it is owned by NRA. This drawing must not be either loaned, copied or otherwise reproduced in whole or in part or used for any purpose without the prior permission of NRA. Transport Infrastructure Ireland (TII) is an operational name of the National Roads Authority.

© Ordnance Survey Ireland 2022/OSi\_NMA\_273. All elevations are in metres and relate to OSi Geoid Model (OSGM02) Malin Head as defined by existing Project Control. All Co-ordinates are in Irish Transverse Mercator Grid(ITM) as defined by OSi active GPS station Tallaght College (TLLG). Map data copyrighted OpenStreetMap contributors and available from https://www.openstreetmap.org